


Kedarnath Badrinath Yatra



START POINT: Rishikesh (ALTITUDE: 390METER)

CAR TRAVEL: 210 kms, 7-8 hours drive

DESTINATION: Gaurikund (ALTITUDE: 1500 METER)

NIGHT STAY: Gaurikund

DAY 1



RAFTING IN GANGA

DAY 1: RISHIKESH TO GAURIKUND Morning:

Start from Rishikesh and start your travel towards Gaurikund, Uttarakhand.

Afternoon:

You will cross various towns to reach your destination like, Devprayag, Sirnagar, Dhari Devi. Do visit Dhari Devi temple which is 500m trek from the highway. It takes around 15-20 mins to

walk to the temple.

Evening:

After Dhari you will cross Rudraprayag, Tilwara, Agustmuni, Guptkashi and will finally park your vehicle in Sonprayag . After Sonprayag take a shared taxi till Gaurikund which is 5 kms from there. Your night stay will be in Gaurikund.



DHARI DEVI TEMPLE



DEVPRAYAG

Sightseeing:

Pilgrims will see many famous places while travelling to their destination like Devprayag and Rudraprayag river confluence. While leaving from Rishikesh they will see many rafts coming down the Ganga doing white water rafting.



START POINT: Gaurikund (ALTITUDE: 1500 METER)

> 19 kms, 7-8 hours TREK:

DESTINATION: Kedarnath (ALTITUDE: 3580 METER)

NIGHT STAY: Kedarnath



SANKRACHARYA SAMADHI



BHAIRAV TEMPLE

Morning:

Start your trek for Kedarnath from Gaurikund, You will cross Jungle Chatti, Bheemballi, Choti Lincholi

DAY 2

and Badi Lincholi to reach the temple.

Afternoon:

You will cross Jungle Chatti, Bheemballi, Choti Lincholi and Badi Lincholi to reach the temple.

Evening:

In the evening attend the aarti with thousands of other devotees. Also visit Bheem shila,

Shankracharya samadhi and Bhairav Temple.

Bhairav temple is 700 meters from the main

temple.




START POINT: Kedarnath (ALTITUDE: 3580 METER)

TREK: 19 kms, 5-6 hours drive

DESTINATION: Guptkashi (ALTITUDE: 1300 METER)

NIGHT STAY: Gaurikund

DAY 3



GUPTKASHI TEMPLE

Start early from Kedarnath to reach your

Morning: destination in the evening.

Afternoon: You will again trek down the same way you went

up.

Evening: In the evening you can go to Kashi Vishvanath

temple in Guptkashi.



Sightseeing:

While coming back from the Kedarnath temple you will be able to see the the Kedarnath Peak shining from the Himalayan Heavens.



START POINT: Guptkashi (ALTITUDE: 1300 METER)

41 kms, 2 hours drive TREK: 3 Kms CAR TRAVEL:

DESTINATION: Tungnath, Chandrashila (ALTITUDE: 3680 METER)

NIGHT STAY: Camps in Baniyakund



TUNGNATH TEMPLE

Morning:

Leave early from Guptkashi and have breakfast on the way to Tungnath. Start your trek from Chopta.

DAY 4

To reach the Tungnath temple devotees will have to trek a steep ascent of 3 kms.

Afternoon:

To reach Chandrashila they will have to trek further 1.5 kms which is again a hard climb. They will see many majestic peaks of the Himalayas from Chandrashila. Finally they will return to Chopta after the trek.

Enjoy the peace of the camps and look up the sky **Evening:** for millions of stars twinkling from above.

Sightseeing:

If you get time to visit Chandrashila in either early morning or evening do experience the Sunrise or Sunset from there. It will be the one of the most beautiful experiences of your life.



CHANDRASHILA



START POINT: Baniyakund (ALTITUDE: 2600 METER)

CAR TRAVEL: 142 kms, 5 hours drive

DESTINATION: Badrinath (ALTITUDE: 3100 METER)

NIGHT STAY: Badrinath





MANA VILLAGE

Morning:

Start early from Baniyakund and you will cross Gopeshwar, Chamoli, Helang, Joshimath to reach


Badrinath.

Afternoon:

On the way to Badrinath you can visit Narsingh temple in Joshimath. Auli is 10 kms from Joshimath which can be also visited if time allows.

Evening:

Have your Darshan and go to visit Mana village which has Saraswati river, Bheem Pul, Ganesh Gufa, Byas Gufa and Ghantakaran temple.



NARSINGH TEMPLE JOSHIMATH



VIEWS FROM MANA VILAGE

Sightseeing:

There are many places where devotees can go near Badrinath like Mana village.

Vasudhara falls is also near Badrinath. To reach there pilgrims will have to trek 3 kms from Mana village.



START POINT: Badrinath (ALTITUDE: 2600 METER)

CAR TRAVEL: 142 kms, 5 hours drive

DESTINATION: Badrinath (ALTITUDE: 3100 METER)

NIGHT STAY: Badrinath



Start your last day by having early Darshan in Badrinath temple and leave for Rishikesh.

DAY 6

Afternoon: You will come back to Rishikesh crossing lots of small towns and villages of Garhwal Himalayas.

Evening: In the evening express your gratitude to Maa Ganga for competing your yatra successfully.

For More Details

Call or Whatsapp: +91-9258385868
Email id - connect@walktohimalayas.in



Supporting Partner - The Himalayan People

